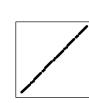




This drawing is to be read in conjunction with the Landscape Management Specification (LMS)



Site boundary - red line



Grass areas (section 3.0 within LMS)

Wildflower areas

(section 4.0 within LMS)

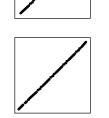


Native species woodland (section 8.0 within LMS)

Hedging (section 9.0 within LMS)



New specimen trees



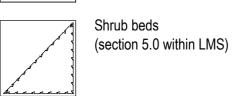
Site boundary - blue

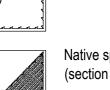


Existing vegetation to be retained (section 2.0 within LMS)

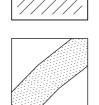


(section 2.0 within LMS)





Native species shrub mix (section 7.0 within LMS)



Water course (section 11.0 within LMS)

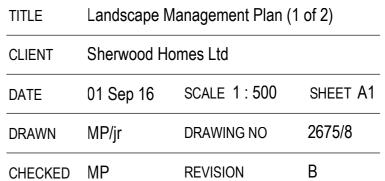
(section 11.0 within LMS)



This drawing is the copyright of Rosetta Landscape Design and cannot be reproduced in any form without the express consent of the company. Written and scaled dimensions to be checked on site, any discrepancies reported prior to work commencing. If in doubt please ask.

This drawing has been prepared for the purpose of planning approval.

PROJECT Charlestown Works, Glossop





Chartered Landscape Architects

1 Isis Court Rosetta Way York YO26 5NA Telephone +44 (0)1904 794276 Facsimile +44 (0)1904 786962

Email design@rosettalandscape.co.uk Web www.rosettalandscape.co.uk